

NATIONAL AGROMET CENTRE (NAMC) PAKISTAN METEOROLOGICAL DEPARTMENT SECTOR H-8/2, ISLAMABAD

http://www.pakmet.com.pk/WFF/weather for farmers

Phone: +92-51-9250592 email: dirnamc@yahoo.com

Sr. No.	Station	Precipitation (mm)			Air Temperature (°c)			Soil Temperatures (°c)						Sunshine	Wind		
		Normal	Actual	Dep	Tmin Dep	Tmax Dep	Mean	5cm	10cm	20cm	30cm	50cm	100cm	Duration (hours)	Speed (km/hr)	к.н (%)	ETO (mm/day)
1	TANDOJAM	0.6	0.0	-0.6	-2.8	-3.2	16.7	19.4	19.9	19.8	18.5	20.2	21.5	90.3	2.1	50	2.7
2	SAKRAND 🕁	0.0	0.0	0.0	-2.4	-2.9	15.5	24.0	21.8	•••	18.9	20.3	21.6	92.6	5.2	50	3.1
3	ROHRI	0.0	0.0	0.0	-2.9	-3.9	16.3	23.7	21.0	19.1	19.8	19.4	22.7	84.9	5.5	42	3.1
4	USTA MUHAMMAD	0.0	0.0	0.0	-3.7	-4.4	14.4	21.5	21.1	19.2	17.6	19.6	21.3	•••	2.5	43	2.3
5	QUETTA	1.7	21.0	19.3	-3.1	-4.9	4.1	7.5	6.7	4.7	-0.4	4.4	7.1	55.4	6.3	55	1.9
6	KHANPUR	0.1	0.0	-0.1	-3.4	-3.4	13.9	16.5	15.2	15.4	15.8	16.6	18.5	68.0	6.1	46	2.8
7	MULTAN	1.1	0.5	-0.6	-3.1	-2.8	13.4	•••	•••	•••	•••	•••	•••	46.8	3.7	46	2.1
8	LAHORE	2.3	4.8	2.5	-4.2	-3.3	13.5	15.4	13.7	13.5	13.4	•••	15.9	63.4	3.5	54	2.1
9	FAISALABAD	1.3	6.3	5.0	-3.4	-2.9	12.8	18.6	16.6	13.9	13.3	14.1	16.0	57.5	4.7	53	2.2
10	SARGODHA	1.6	8.7	7.1	-2.8	-3.2	13.1	16.8	14.9	14.0	14.4	15.5	17.2	48.1	3.3	57	1.8
11	JHELUM	3.3	5.4	2.1	-3.2	-3.4	12.6	14.7	13.9	12.9	12.7	13.7	•••	45.0	2.5	55	1.7
12	RAWALPINDI	3.4	16.4	13.0	-2.3	-4.4	10.2	12.4	11.0	10.4	10.6	10.9	12.9	30.3	3.5	68	1.5
13	DIKHAN	1.5	3.4	1.9	-2.8	-2.7	12.4	•••	•••	•••	•••	•••	•••	56.3	3.6	49	2.0
14	PESHAWAR	4.1	13.6	9.5	-3.7	-3.9	10.4	13.4	11.6	10.9	11.7	12.4	13.5	27.9	2.1	56	1.4
15	SKARDU	1.0	32.1	31.1	-0.9	-3.1	0.2	•••	•••	•••	•••	•••	•••	11.3	1.9	63	0.9
16	GILGIT	0.6	1.4	0.8	-1.2	-3.2	5.5	•••	••••	••••	•••	••••	•••	18.7	2.4	49	1.4

Meteorological conditions during 2^{ad} decade of February, 2012

Table-1: Meteorological parameters for selected station of Pakistan. "Dep" in the table stands for difference from climatic normal, i.e. actual value minus normal. And "% Dep "is calculated by the formula; Dep divided by Normal multiplied by 100. Tmin & Tmax stands for minimum and maximum temperatures respectively. ETo stands for reference crop evapotranspiration. *** stands for no data and (\$\$\phi\$) indicates the station with five years climatic (normal) data for computing departures.

Past Weather (11th February to 20th February, 2012):

Light to moderate rain with snowfall over hills is reported from the agricultural plains of KPK, Punjab, Northwest Balochistan, Kashmir and Gilgit Baltistan during the period. Whereas dry weather is reported from the agricultural plains of Sindh.

1.1 Punjab

Scattered rainfall reported from most of the agricultural plains of Punjab during the decade, chief amount recorded at Murree, Rawalpindi/Islamabad and Sialkot (Fig. 1.a). Decadal maximum temperature and minimum temperature both dropped below normal by 3.3°C & 3.2°C respectively, in the province. Mean values of wind speed, relative humidity and ETo were recorded as 3.9 km/hr, 54 %, and 2.0 mm/day respectively (Fig 3-4).

1.2 Sindh

Mainly cool & dry weather is reported from the entire agricultural plains of Sindh during the decade. Decadal maximum temperature and minimum temperature both dropped below normal by 3.3°C & 2.7°C respectively, in the province. Mean values of wind speed, relative humidity and ETo were recorded as 4.3 km/hr, 47 %, and 3.0 mm/day respectively.

1.3 Khyber Pakhtoon Khawa (KPK)

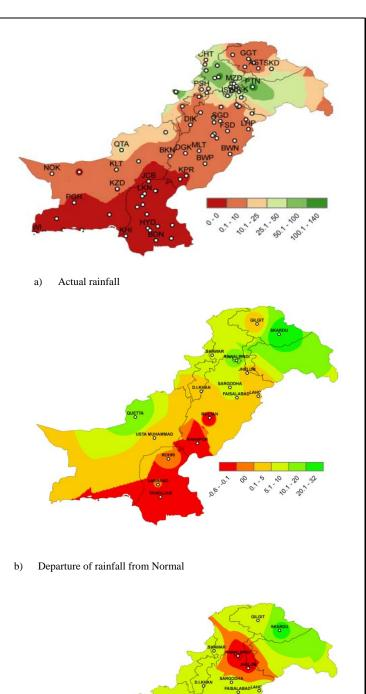
Rainfall in favourable amount reported from most of the agricultural plains of KPK; mainly from Parachinar, Dir, Kalam, Balakot and Malamjabba etc. Decadal maximum temperature and minimum temperature both dropped below normal by 3.3°C, in the province. Mean values of wind speed, relative humidity and ETo were recorded as 2.9 km/hr, 53 %, and 1.7 mm/day respectively.

1.4 Balochistan

Mainly cold and dry weather is reported from most of the agricultural plains of Baluchistan except few places like Zhob, Quetta and Kallat etc. In the northern Balochistan decadal maximum temperature and minimum temperature both dropped below normal by 4.7 & 3.4°C respectively. Whereas mean values of wind speed, relative humidity and ETo were recorded 4.4 km/hr, 49 %, and 2.1 mm/day respectively.

1.5 Gilgit Baltistan and Azad Jammu & Kashmir

Rainfall in favourable amount reported from some of the agricultural plains Gilgit Baltistan and Azad Jammu & Kashmir mainly from Pattan, Rawalakot and Gurhi Dopatta etc. In Gilgit Baltistan region; decadal maximum temperature and minimum temperature both dropped below normal by 3.2°C & 1.1°C respectively. Whereas mean values of wind speed, relative humidity and ETo were recorded as 2.1 km/hr, 56 %, and 1.2 mm/day respectively.



July 201



c) Departure of rainfall from Previous Decade

Figure.1: Rainfall distribution during previous decade in "mm"

2 (a) <u>Past Weather for Major Agricultural Plains</u> (11th February to 20th February, 2012)as per Table-1

2.1 RAMC, Rawalpindi (Potohar region)

Rainfall reported as 16.4 mm during the decade, weather remained cloudy for 6 days and average relative humidity recorded as 68%. Mean night temperature was 4.5°C while day temperature recorded as 15.8°C with 30.3 hours bright sunshine duration. Wind speed recorded as 3.5 Km/hr with mean direction westerly. Presently only one crop (rainfed conditions) is grown at the station as detailed below.

Wheat (Chakwal-97): Good condition at *Shooting* stage

2.2 RAMC, Tandojam (Lower Sindh)

No rainfall reported during the decade however weather remained cloudy for 6 days and average relative humidity recorded as 50%. Mean night temperature was 8.0°C while day temperature recorded as 25.3°C with 90.3 hours bright sunshine duration. Wind speed recorded as 2.1 Km/hr with mean direction north-westererly. Presently only one crop (irrigated conditions) is grown at the station as detailed below.

Wheat (TD-I): Good condition at *Milk-maturity* stage.

2.3 RAMC, Faisalabad (Central Punjab)

Rainfall reported as 6.3 mm during the decade, weather remained cloudy for 9 days and average relative humidity recorded as 53%. Mean night temperature was 5.6°C while day temperature recorded as 20.0°C with 57.5 hours bright sunshine duration. Wind speed recorded as 4.7 Km/hr with mean direction north-westerly. Presently two crops (irrigated conditions) are grown at the station as detailed below.

Wheat: Excelent condition at *Shooting* stage. Sugarcane: Good condition, *Tillering* stage completed.

2.4 RAMC, Quetta (Northern Balochistan)

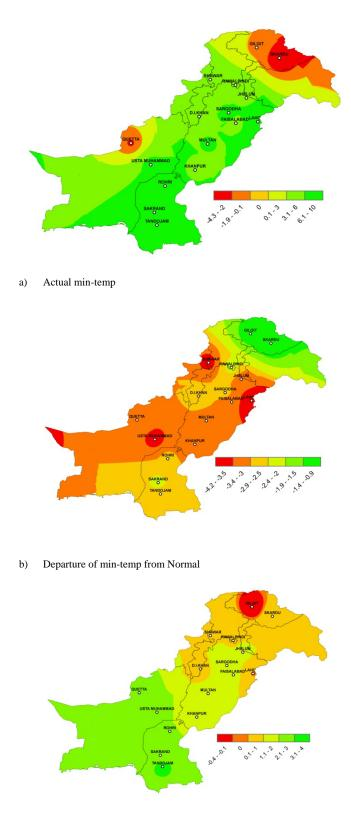
Rainfall reported as 21.0 mm during the decade, weather remained cloudy for 7 days and average relative humidity recorded as 55%. Mean night temperature was -2.2 °C while day temperature recorded as 10.3 °C with 55.4 hours bright sunshine duration and wind speed recorded as 6.3 Km/hr with mean direction southerly. Presently only one crop (rainfed conditions) is grown at the station as detailed below.

Wheat (Local): Good condition at *Tillering* stage.

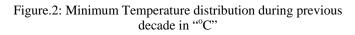
2.5 RAMC, Usta Muhammad (Eastern Balochistan)

No rainfall reported during the decade however weather remained cloudy for 6 days and average relative humidity recorded as 43%. Mean night temperature was 6.6°C while day temperature recorded as 22.2°C. Wind speed recorded as 2.5 Km/hr with mean direction southerly. Presently two crops (irrigated conditions) are grown at the station as detailed below.

Wheat (Lasani): Good condition at *Heading* stage. Mastard: Good condition at *Maturity* stage.



c) Departure of min-temp from Previous Decade



2(b) Past Weather for sub regional Agricultural Plains (11th February to 20th February, 2012) 2.6 Rohri

During the decade no rainfall occurred however weather remained cloudy for 8 days and average relative humidity recorded as 42 %. Mean night temperature was 9.5° C while day temperature recorded as 23.0° C with 84.9 hours bright sunshine duration. Wind speed recorded as 5.5 Km/hr with mean direction *north-easterly*.

2.7 Skardu

During the decade 32.1 inches snowfall occurred, weather remained cloudy for 8 days and average relative humidity recorded as 60 %. Mean night temperature was -4.3 °C while day temperature recorded as 4.7° C with 11.3 hours bright sunshine duration. Wind speed recorded as 1.9 Km/hr with mean direction *north-westerly*.

2.8 Multan

During the decade rainfall occurred as 0.5 mm however weather remained cloudy for 9 days and average relative humidity recorded as 46 %. Mean night temperature was 6.1° C while day temperature recorded as 20.7° C with 46.8 hours bright sunshine duration. Wind speed recorded as 3.7 Km/hr with mean direction *northerly*.

2.9 Lahore

Rainfall reported as 4.8 mm during the decade, weather remained cloudy for 7 days and average relative humidity recorded as 54 %. Mean night temperature was 7.6°C while day temperature recorded as 19.4°C with 63.4 hours bright sunshine duration. Wind speed recorded as 3.5 Km/hr with mean direction *north-westerly*.

2.10 Peshawar

Rainfall reported as 13.6 mm during the decade, weather remained cloudy for 9 days and average relative humidity recorded as 56%. Mean night temperature was 4.6 °C while day temperature recorded as 16.1 °C with 27.9 hours bright sunshine duration. Wind speed recorded as 2.1 Km/hr with mean direction *north-westerly*.

2.11 Khanpur

During the decade no rainfall occurred however weather remained cloudy for 8 days and average relative humidity recorded as 46%. Mean night temperature was 5.5°C while day temperature recorded as 22.2°C with 68.0 hours bright sunshine duration. Wind speed recorded as 6.1 Km/hr with mean direction *north-easterly*.

2.12 Sargodha

Rainfall reported as 8.7 mm during the decade, however weather remained cloudy for the entire period and average relative humidity recorded as 57 %. Mean night temperature was 6.4° C while day temperature recorded as 19.8° C with 48.1 hours bright sunshine duration. Wind speed recorded as 3.3 Km/hr with mean direction *south-westerly*.

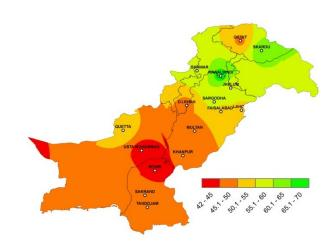


Figure.3: Relative Humidity in percentage

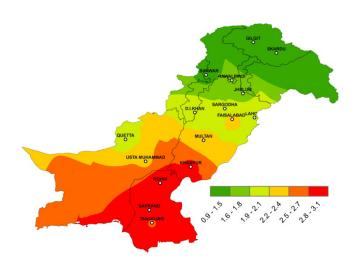


Figure.4: Reference Crop Evapotranspiration "ETo" in mm/day

2.13 Gilgit.

Rainfall reported as 1.4 mm during the decade however weather remained cloudy for the entire period and average relative humidity recorded as 49 %. Mean night temperature was -4.3 °C while day temperature recorded as 4.7 °C with 18.7 hours bright sunshine. Wind speed recorded as 2.4 Km/hr with mean direction *easterly*.

2.14 Jhelum

Rainfall reported as 5.4 mm during the decade, weather remained cloudy for the entire period and average relative humidity recorded as 55%. Mean night temperature was 5.9° C while day temperature recorded as 19.3° C with 45.0 hours bright sunshine duration. Wind speed recorded as 2.5 Km/hr with mean direction *north-westerly*.

2.15 D.I. Khan

Rainfall reported as 3.4 mm during the decade, weather remained cloudy for 6 days and average relative humidity recorded as 49%. Mean night temperature was 5.3° C while day temperature recorded as 19.4° C with 56.3 hours bright sunshine duration. Wind speed recorded as 3.6 Km/hr with mean direction *north-westerly*.

2.16 Sakrand

During the decade no rainfall occurred however weather remained cloudy for 8 days and average relative humidity recorded as 50%. Mean night temperature was 6.8°C while day temperature recorded as 24.2°C with 92.6 hours bright sunshine duration. Wind speed recorded as 5.2 Km/hr with mean direction *north-easterly*.

3. <u>Ten days Weather advisory for Farmers</u> (21st February to 29th February, 2012)

3.1 <u>Temperature Forecast:</u>

Below normal night Temperatures are likely in parts of Upper Punjab, Upper KPK, Kashmir and Gilgit Baltistan from 23rd to 29th February, 2012. While normal temperature range is expected in other parts of the country.

3.2 Rain Forecast:

- ✤ Punjab: Scattered rain with snowfall over the hills is expected in Punjab on 21st & 22nd February, 2012.
- Khyber Pakhtoonkhawa: Scattered rain with snowfall over the hills is expected in KPK on 21st & 22nd February, 2012.
- Sindh: Mainly dry weather is expected during the decade.
- **Balochistan:** Mainly dry weather is expected during the decade.
- Kashmir & Gilgit-Baltistan: Rain/snowfall over the hills is expected in Kashmir and Gilgit Baltistan from 21st to 23rd February, 2012.

3.3 Wind Forecast:

Normal wind pattern is likely in most parts of the country. However gusty winds are expected in areas during the rainy spell.

3.4 Advisory for Farmers:

- Wheat crop is in heading/flowering development stages in the agriculture plains of the country. Farmers should irrigate the crops as per requirement keeping the above forecast of coming rains in mind.
- Farmers should now accelerate weeds removing operations to save soil moisture and other nutrients from weeds.